

## "WE ARE STILL HERE."


### A REPORT ON PAST, PRESENT, AND ONGOING HARMS AGAINST LOCAL TRIBES

Developed in collaboration with representatives from the Fernandeño Tataviam Band of Mission Indians, Gabrieleno/Tongva San Gabriel Band of Mission Indians, Gabrielino Tongva Indians of California Tribal Council, San Fernando Band of Mission Indians, and San Manuel Band of Mission Indians.









### A REPORT ON PAST, PRESENT, AND ONGOING HARMS AGAINST LOCAL TRIBES

Report prepared for the County of Los Angeles – January 2023

Los Angeles City/County Native American Indian Commission

Los Angeles County Department of Arts and Culture

In collaboration with representatives from:
Fernandeño Tataviam Band of Mission Indians
Gabrieleno/Tongva San Gabriel Band of Mission Indians
Gabrielino Tongva Indians of California Tribal Council
San Fernando Band of Mission Indians
San Manuel Band of Mission Indians

Authors:

Ashley Dobson, Avid Core Tremayne Nez, Avid Core

Principal Investigator: Desireé Martinez, MA, RPA, Cogstone Resource Management, Inc.

Meeting Facilitation: Jenna Tourjé-Maldonado, Kearns & West Christian Mendez, Kearns & West

Designer: Sarah Cox, Avid Core

Right: Robert Martinez, Elders Council, San Fernando Band of Mission Indians; Julia Samaniego, Sofya Samaniego-Ervin, Linkyn Ervin, and Josefyna Garcia, Fernandeño Tataviam Band of Mission Indians: Samantha Morales Johnson, Tribal Council, Gabrieleno/Tongva San Gabriel Band of Mission Indians (Photo Credit: Johnny Pérez); and Dora Dorame, Elder, Jon Dorame, Julias Jacques, and Katie Dorame, Gabrielino Tongva Indians of California (Photo Credit: Josef Jacques)






Cogstone Project Number: 5475

### **TABLE OF CONTENTS**

BACKGROUND	.3
The Process	
HISTORY IN BRIEF	.6
HARMS CONTINUE TO STEM FROM LAND THEFT AND SEIZURE	.9
HARMS CANNOT BE DISCUSSED ONLY AS PART OF HISTORY	11
Ongoing Harm: Cultural Knowledge Denied	.17 19
NEXT STEPS	23
REFERENCES	25







### THIS LAND WAS ORIGINALLY AND IS STILL INHABITED AND **CARED FOR BY THE** TONGVA, TATAVIAM, SERRANO, KIZH, AND CHUMASH PEOPLES.

As recognized by the County of Los Angeles in its formal Land Acknowledgment, adopted November 1, 2022.

### **BACKGROUND**

In July 2021, Supervisors Hilda Solis and Janice Hahn brought forth a motion intended to acknowledge and apologize for the historical mistreatment of California Native Americans by Los Angeles County. The motion stated that it is "critical that truth-telling begins with the First Peoples of what is now known as the County of Los Angeles (County), and that the histories and the people who have been intentionally erased are acknowledged and receive official apologies."

To support the gathering of input to inform ways in which the County has harmed local Tribes, the County Board of Supervisors (Board) unanimously passed a motion on October 5, 2021 that directed the Department of Workforce Development, Aging and Community Services (WDACS); Los Angeles City/County Native American Indian Commission (LANAIC), and the Department of Arts and Culture (Arts and Culture) to hire a consultant. Cogstone Resource Management, Inc. (Cogstone), in partnership with Kearns & West and Avid Core, was selected as the consultant and has prepared the following report in collaboration with participating Los Angeles County Tribes (listed below).

### The Process

Cogstone facilitated meetings and gathered feedback from a group of designated representatives from Tribes whose ancestral lands intersect with Los Angeles County's present-day boundaries Referred to in this report as Tribal Representatives, the group was asked to share lived experiences and oral histories; to provide information to update the County of Los Angeles' understanding of the history of the region and Tribal communities; and to give input to advance truth, healing, and transformation on the ways the County has harmed local Tribes. The work was conducted in three phases, each phase focused on a specific outcome while acknowledging and accounting for the overlap between the topics of land acknowledgement, land access, and harms.

The California Native American Heritage Commission provided their AB 52 list of 22 Native American Tribes with ties to Los Angeles County to LANAIC in December 2021. All 22 Tribal governments with generally five tribal affiliations—the Tongva, Tataviam, Serrano, Kizh, and Chumash Peoples—were invited to participate.

Designated representatives from the following Tribes participated consistently in the facilitated sessions held between March and December 2022.

- Fernandeño Tataviam Band of Mission Indians
- Gabrieleno/Tongva San Gabriel Band of Mission Indians
- Gabrielino Tongva Indians of California Tribal Council
- San Fernando Band of Mission Indians
- San Manuel Band of Mission Indians

## BREAKING THE CYCLE OF HARM

Members of the Morales Family, Gabrieleno/Tongva San Gabriel Band of Mission Indians, holding a map of their land grant

> Photo Credit: Johnny Pérez



### "WHAT IS DONE TO THE LAND IS DONE TO THE PEOPLE."

Kimberly Morales-Johnson,
 Gabrieleno/Tongva San Gabriel
 Band of Mission Indians

### **Intent of this Report**

Harms cannot be discussed only as part of the past.

Multigenerational trauma—land seizure, disease,
subjugation, relocation, broken promises, and genocide—
continues to impact Native peoples. The following report is
not intended to be a full chronicle and timeline of all harms
perpetrated against Tribes located in what is now known as
the County of Los Angeles.

Instead, we heard a common theme in our discussions with the Planning Group: The County must go beyond an apology for harms and take action. The following report outlines the actionable steps identified by the Planning Group.

Taking the action steps outlined will help the County make progress toward breaking the cycle of harm. As one Tribal representative put it, local Tribes are having the same conversations their parents and grandparents have had; they are participating in this process now in the hopes that their children and grandchildren don't have to repeat it again. This ongoing harm of disregard could start to be healed with action.

# THE COUNTY OF LOS ANGELES SITS ON STOLEN LAND.

The following is not intended to be an all-encompassing history of the Tribes in the County of Los Angeles. Instead, it aims to offer a broad overview of the harm of land theft and seizure by government entities and individuals so that readers of this report can have context to understand the need for the outlined action steps.

The real history of the land, now known as the County of Los Angeles, centers the Tongva, Tataviam, Serrano, Kizh, and Chumash Peoples and begins long before Spanish settlers arrived. The Tribes in this area thrived because of their unique relationship with the land and their stewardship approach to land conservation.

In 1542, the first European expedition landed on Catalina Island, home to the Tongva, and made the first ever recorded contact between the Spanish people and the Native people of modern-day Los Angeles County. Other European explorers made contact with the Tongva in the intervening years (Portuguese explorer Sebastián Rodríguez Cermeño in 1595 and Spanish explorer Sebastián Vizcaino in 1602) but permanent settlement did not occur until the Portola Expedition in 1769.

The Spanish crown returned in 1769 to build missions and pueblos to supply the Philippines-Acapulco trade ships sailing the Pacific with food and other necessities. Further, presidios were built to protect the missions and pueblos from possible encroachments by Russia and France into Alta California. As the Spanish expanded along the coast of Alta California, they enslaved Native peoples, forcing them to build and maintain the missions, pueblos, and presidios for the Spanish settlers while enduring unspeakable abuse at the hands of Spanish soldiers. Local Tribes were forced to move from their villages and give up their languages and culture. Tribes were given new names after the missions, which is reflected in the names of many local Tribes today.

When the Spanish colonized lands throughout the world, including Alta California, their actions were regulated by the "Recopilación de Leyes de los Reynos de las Indias." Signed in 1680 and consisting of four volumes, the Recopilación outlined the rights of the inhabitants of the land during colonization which included, "[rights to] their possessions, the right to as much land as they needed for their habitations, for tillage, and for the pasturage of their flocks." In Alta California, this meant that the Spanish held the land in trust for Indians (i.e., the Indians maintained their Native title to the land, water, and mineral rights) living in and around missions, but these rights did not extend to the unconverted Indian people still living in their traditional villages. When Pedro Fages took over as Governor of California, he began issuing land grants for ranchos to various Spaniards to only use the lands if they did not encroach upon Indian villages (aka rancherias by the Spanish) or harm the Indians.

After winning its independence from Spain through war, Mexico proclaimed emancipation in 1826, Mexico continued to adhere to Spanish laws requiring Indians' houses, farms, orchards, and fields in and around their villages be set aside for their use. The secularization of the missions in 1833 resulted in Spanish-born padres being replaced with Mexican-born padres. Mission property was to be distributed to the Indian Neophytes (those baptized by the Catholic Church). However, through a combination of systemic racism and governmental greed, mission lands were stolen from the Neophytes by the Mexican government and given to non-Native families as land grants and/or sold for profit.

When California reached United States statehood in 1850, it initially followed Spanish and Mexican laws protecting Native title to the land. The State of California in its 1850 California for the Government and Protections of Indians stated in Section 2 that: "Persons and proprietors of lands on which Indians are residing shall permit such Indians peaceably to reside on such lands, unmolested in the pursuit of their usual avocations for the maintenance of themselves and their families; .... nor shall they be forced to abandon their homes or villages where they have resided for a number of years." Although the Act states that Indians should be allowed to live on the land undisturbed, the Act allowed for the Justice of the Peace to remove Indians from land owned by White settlers, Further the Act allowed for the indenture of Indian children and the forced labor of convicted Indians whose bond was paid for by a white settler.

The Act to Ascertain and Settle the Private Land Claims in the State of California, passed by Congress in 1851, did not require Indians to make land claims as their Native title was never extinguished. The Act only applied to those private lands claims whose title was derived from the Spanish and Mexican governments. However, in practice, Native titles were not always respected, and many Native Peoples lost their lands within this period to encroaching settlers. Through subsequent federal and state legislation that upheld these claims by settlers, Tribes lost their land, water, and mineral rights.

Throughout the 1800s, the U.S. was on a mission to eradicate Native American Tribes. Between 1851 and 1852, the U.S. Government Treaty Commissioners signed what would become known as the "18 lost treaties." The treaties set aside 8.5 million acres in California for Indian reservations and pledged to compensate Tribes for ceded land. Much of the land set aside was highly sought after by white settlers and after increased pressure from California representatives, the U.S. Congress never ratified the treaties, and they were forgotten.

These centuries of displacement, enslavement, incarceration, and genocide from successive waves of settlers—the Spanish, the Mexicans, and then Americans—mean that most local Tribes don't hold the present-day titles to their ancestral lands.

# HARMS CONTINUE TO STEM FROM THE INITIAL HARM OF LAND THEFT AND SEIZURE.

### "TRUTH IS THE FIRST STEP TO THE RECOVERY OF OUR STOLEN LAND AND BROKEN PROMISES."

—Chairman Robert Dorame, Gabrielino Tongva Indians of California Native Peoples see the domino effect of having their land stolen every day. The Tongva, Tataviam, Serrano, Kizh, and Chumash Peoples still struggle for recognition of their existence, recognition of their sacred spaces, and recognition of past harms that impact their communities economically, socially, culturally, and physically. They face discrimination because of their distinct cultures, identities, and ways of life, and are disproportionately affected by poverty and marginalization. Much of local Tribes' ancestral lands have been developed into some of the County's most expensive zip codes and Tribal members who remain in the County's present-day boundaries are continually priced out of their neighborhoods. They have been robbed of generational wealth and the opportunities that come with it.

While the resulting land theft and seizure is a loss of assets, this does not accurately capture the harm for local Tribes. When the land was taken, the relationship between land and Tribes was severed. They lost access to food, to housing, to history. Vital connections to identity and culture were cut off.

Local Tribes have worked toward land return for decades but have faced numerous barriers and been told repeatedly by the County and other government agencies that it is not feasible.

When the County embarked on a process to return Bruce's Beach to the Bruce family in April 2021 without an acknowledgment of the First Peoples, Tribal representatives said it was another harm and form of erasure in a long line of injustices. Although the Board of Supervisors in discussing the final motion on Bruce's Beach at the June 28, 2022 Board meeting did acknowledge the injustices done to the First Peoples whose land was also forcibly taken, the harm had already been done. One Tribal representative said it is "insulting" to have been told by some County representatives they can't return land when it has been done for others, including for other marginalized people.

Tribal representatives said they felt pitted against another marginalized group, something they did not want, with the County's decision to return land to the Bruce family before returning land to local Tribes. One Tribal representative shared that they saw the County take a two-pronged action approach to rectifying this harm for the Bruce family. The first was that the present-day title was transferred to the Bruce family's descendants, and the second was that they were offered a form of reparations. They said they were hopeful a similar approach could be taken when amending harms against local Tribes.

# HARMS CANNOT BE DISCUSSED ONLY AS PART OF HISTORY.

### **RECOMMENDED ACTIONS**

The County should take steps to not only correct the initial harm of land dispossession but also the resulting harms with lasting impact. Tribal representatives provided a few examples of actionable next steps the County could take to start to remedy the harms caused by land seizure:

- PRIORITIZE THE FORMATION OF THE TRIBAL RELATIONS OFFICE (TRO), which would serve as a
  liaison and point of contact for all Tribal concerns. The TRO is necessary to provide the
  consistency needed to strengthen relationships with the local Tribes and build on the
  County's commitment to reducing and mitigating harm to the greatest extent possible.
  It should be staffed by qualified Native Peoples and the hiring and recruitment process
  should be designed to attract and prioritize talent from local Tribes.
- DEVELOP POLICIES AND PROCEDURES TO ESTABLISH A PROCESS FOR LAND RETURN TO
  THE FIRST PEOPLES. Once the TRO is established, the Office should work with local
  Tribes, existing Tribal cultural organizations and Tribal land conservancies, such as
  the Tongva Taraxat Paxaavxa Conservancy and the Tataviam Land Conservancy, to
  identify specific tracts, prioritizing sacred cultural spaces, and places for land return.
- ADOPT A FIRST RIGHT OF REFUSAL POLICY AND PROCESS FOR LOCAL TRIBES. Should
  County land be identified for sale or disposition, local Tribes should be afforded the
  opportunity to claim the land first, prior to being offered to other parties. Should a local
  Tribe decide they want the lands, this policy should include financial resources to cover
  fees for land deed transfers, land assessment reports, and other associated costs.
- HELP LOCAL TRIBAL COMMUNITY MEMBERS STAY ON THEIR ANCESTRAL LAND by offering affordable housing options and mortgage or rental assistance.
- SHARE A PERCENTAGE OF PROPERTY TAXES WITH LOCAL TRIBAL GOVERNMENTS and
  work with the Tribes to use that money to build community and/or cultural centers and
  support better government-to-government relations.
- INCLUDE ACCURATE HISTORY TAUGHT FROM AN INDIGENOUS PERSPECTIVE in County
  educational programs. Educational programs should include Tribal members and/or
  Elders to share their history and provide cultural perspectives to land access, cultural
  resources, and preservation.

## HARMS ARE ONGOING.





Beverly Folkes, Elders Council member, Fernandeño Tataviam Band of Mission Indians

Photo Credit: Johnny Pérez

Without land, local Tribes have faced countless barriers to cultural realization. Due to land access challenges, Tribal Elders cannot fully transmit their knowledge to future generations. Tribes often do not have permission to hold ceremonies and/or harvest traditional plants on their own homelands. Or if there is permission, there are restrictions on the size of gatherings that can be held, how much plant material that can be harvested, what materials can be used, and even how materials can be used in ceremonies. As a result, many practices have been suppressed for so long that younger generations don't know about them.

Although there are laws in place that require the County to consider impacts to Tribal cultural resources, sacred lands, and cultural places, there are still accounts of destruction and theft of their heritage. Tribal representatives shared they are still working to protect the lands that are left and fighting every day to preserve their culture and sacred spaces and places. One Tribal representative said it often feels like Tribal consultation is just box checking and that their concerns aren't valued. Another Tribal representative shared that the process places the labor, expertise, and knowledge of cultural resource experts from non-federally recognized Tribes below that of federally recognized Tribes, adding additional harm by not evening the playing field.

Further, the lack of a County archaeologist knowledgeable in the local Tribes' histories, cultural resources, and sacred spaces and places located within the County has caused harm through the destruction of sites and disinterment of ancestral remains and their burial items. Currently non-subject matter experts (i.e. planners) review cultural and tribal cultural resource assessments and determine if the assessments, whether for County-led projects or submitted by third parties, are in compliance with local and state laws. Non-subject matter experts, however, lack the background knowledge to recognize if pertinent information is missing or misinterpreted. In addition to improving the qualifications of staff, harm is also caused when these non-subject matter experts fail to do their due diligence in the review process.

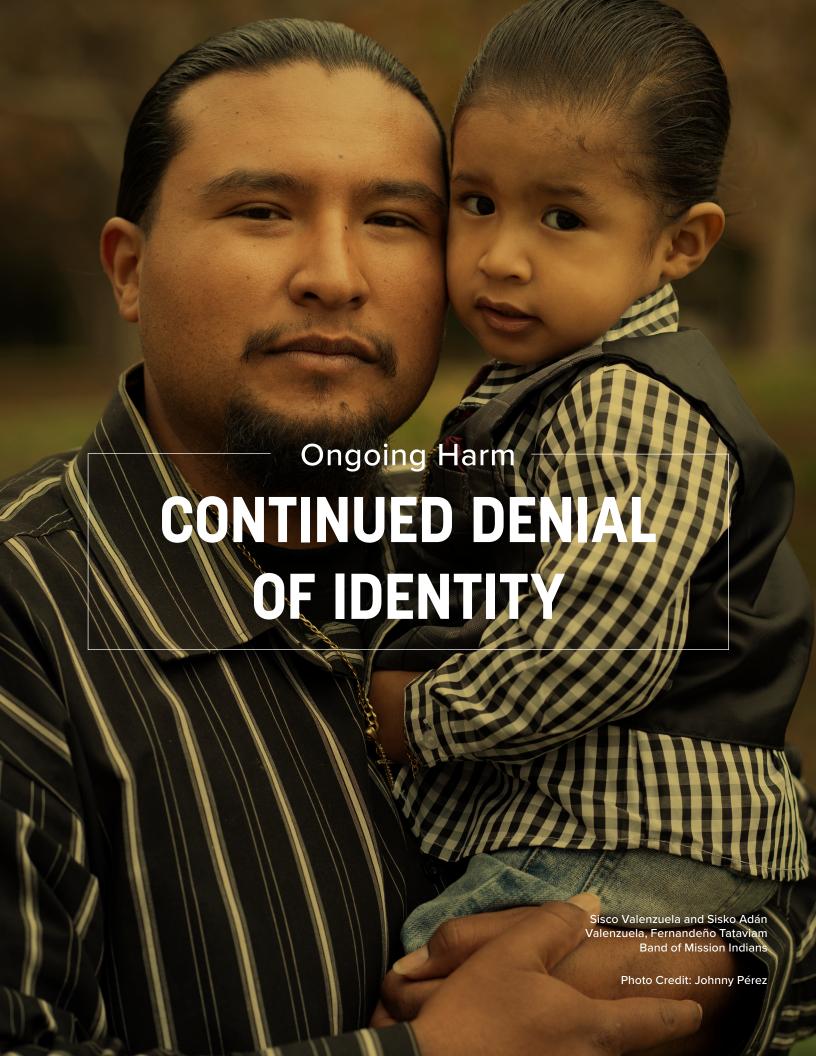
For example, when the Environmental Impact Report (EIR) for the LA Plaza de Cultura y Artes museum (LA Plaza) was completed, the cultural resources consultant hired by LA Plaza stated that the burials at the Campo Santo, Los Angeles' first cemetery that is located between the LA Plaza buildings and the La Iglesia de Nuestra Señora la Reina de los Ángeles (La Placita) and located on County-owned land, were removed and reburied elsewhere. This was based on a single reference. As a result, the area was cleared for the construction of a memorial garden and almost immediately, human remains, relatives of a number of southern California Tribes, were encountered and subsequently removed. If the County had a knowledgeable archaeologist to review the EIR, they would have known that only a handful of burials had been relocated when the cemetery was closed in 1844 and that more than 600 burials still lay within the boundaries of Campo Santo.

### **RECOMMENDED ACTIONS**

 CREATE MECHANISMS AND POLICIES TO ENSURE TRIBAL KNOWLEDGE AND INPUT IS VALUED, INCORPORATED, AND COMPENSATED during California Environmental Quality Act (CEQA) Tribal consultations and/or other outreach activities. The County and the general public must understand that Tribal offices are generally understaffed and spread thin, responses to emails and calls are common so follow ups should be expected on important matters. "MORE MUST BE DONE TO
HOLD THOSE ACCOUNTABLE
THAT STEAL FROM OUR
SACRED GROUNDS. THIS IS
OUR LIFELINE FROM OUR
ANCESTORS TO US AND
WE ARE THE ONLY ONES
WHO WILL PRESERVE AND
PROTECT THEM."

—Chairwoman Donna Yocum, San Fernando Band of Mission Indians

- RETURN ANCESTRAL BELONGINGS, ARTIFACTS, AND DOCUMENTATION TO LOCAL TRIBES.
   The County should work with local Tribes to determine what is culturally significant in County museums and facilities where ancestral belongings are currently stored. The County should relinquish ownership or, if preferred by the Tribe, to determine appropriate access.
- Once created, THE TRO SHOULD SUPPORT THE STORAGE OF CEREMONIAL MATERIALS on County-owned land and/or in County-owned facilities. This storage capacity would only be in support of local Tribes' ability to engage freely in cultural, traditional, and religious practices and would be Tribe-initiated if desired and appropriate.
- SUPPORT TRIBES' ETHNOHISTORIANS TO GATHER, SYNTHESIZE, AND EXPAND ON CURRENT TRIBAL HISTORIES and educational programs to correct the misinformation about the Tribes in the public sphere.
- FUND CURRICULUM DEVELOPMENT FOR EMPLOYEE TRAINING about the history, experience, struggle, and resilience of the County's First Peoples. This education will allow local Tribes to freely engage in ceremonial practices without becoming a public spectacle.
- HIRE A COUNTY ARCHAEOLOGIST TO REVIEW CULTURAL AND TRIBAL CULTURAL RESOURCE
   ASSESSMENT for projects with the County to ensure that they provide accurate information.
   The archaeologist should be vetted by local Tribes and work closely with a team of representatives from local Tribes.
- FOR COUNTY PROJECTS WITH GROUND DISTURBANCE, MANDATE TRIBAL-LED CULTURAL HUMILITY TRAINING AND OVERSIGHT BY STAFF with cultural knowledge to ensure cultural resource monitors can work safely and with respect.



The continued denial of Tribal sovereignty, identity, and significance in the eyes of the Federal government and local governments, including the County, works to diminish the growth of Tribes and contributes to Tribal erasure. There is currently no mechanism for non-federally recognized Tribes to work side-by-side with the County as a government entity.



Eleanor Marie Mia, Treasurer, San Fernando Band of Mission Indians

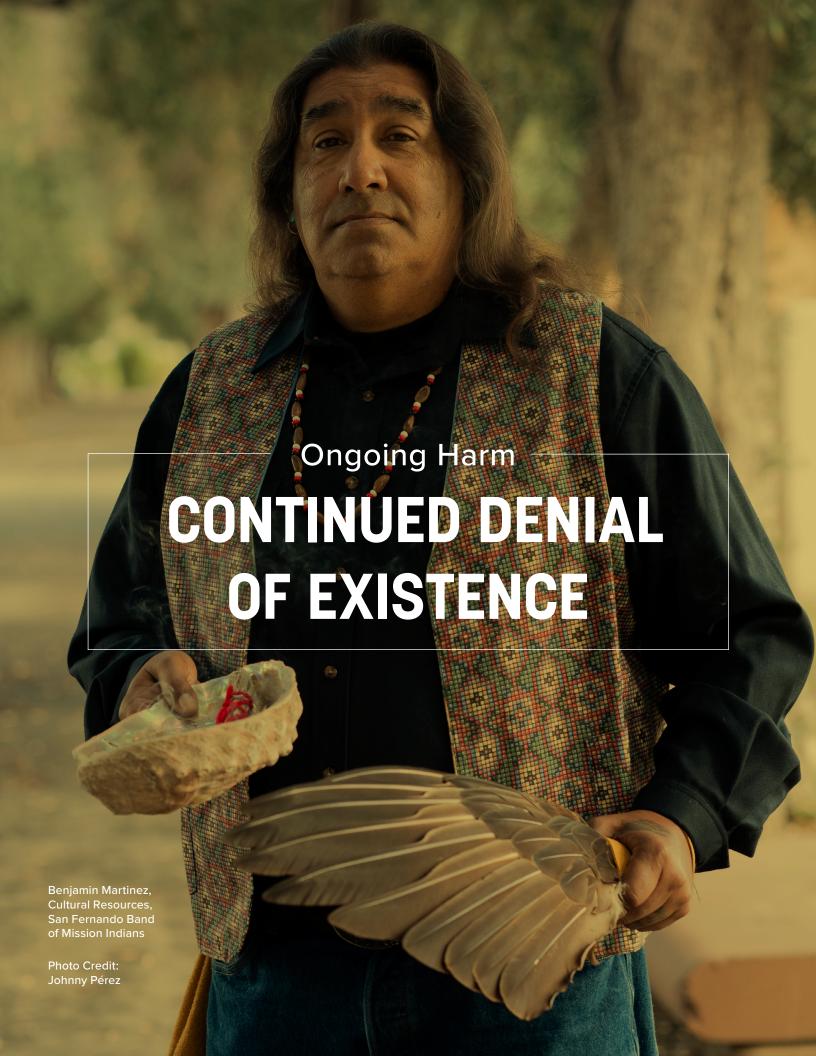
Photo Credit: Johnny Pérez

One Tribal representative shared that local Tribal governments are more than 100 years behind the County's organized government, a direct disadvantage for government-to-government consultation and leaving them reliant on colonial government structures. They said this was felt heavily during the pandemic when Tribal members had to ignore their identity and identify themselves as just a member of the general public to get access to protection and services.

Local universities and museums, including museums operated by the County, have started reaching out to Tribes to start the consultation process for the repatriation of human remains and cultural items affiliated with their Tribe. Tribal representatives shared that this has highlighted several issues, including the lateral harm of often having to work with a federally recognized Tribe in order to accelerate the repatriation process through the Native American Graves Protection and Repatriation Act and not having land to rebury the remains once repatriated. The Tribal representatives said there have also been issues with museums and other agencies reaching out directly to individuals who self-identify as Tribal members without doing the proper due diligence or outreach to local Tribes.

### **RECOMMENDED ACTIONS**

- PUT RESOURCES TOWARD REBUILDING LOCAL TRIBES, which will include steps toward land back, financial backing, and resources to build community and support better government-togovernment relations.
- SUPPORT NON-FEDERALLY RECOGNIZED TRIBES IN EFFORTS TO REPATRIATE ANCESTRAL REMAINS.
   The current process does not provide non-federally recognized Tribes with the resources needed, follow an appropriate timeline, or show the proper respect for the remains. The County should work with local Tribes to identify ways to support these efforts.
- CREATE TRUE COLLABORATIVE RELATIONSHIPS WITH LOCAL TRIBAL GOVERNMENTS that extend
  beyond consultation as mandated by local, state, and federal laws.



"THE COUNTY
WANTS THE
TRIBES TO BE
VISIBLE IN THE
PAST TENSE NOT
THE PRESENT
TENSE. WE ARE
STILL HERE."

—President Rudy Ortega Jr., Fernandeño Tataviam Band of Mission Indians



Alan Salazar, Tribal Elder and Educator, Fernandeño Tataviam Band of Mission Indians

Photo Credit: Johnny Pérez

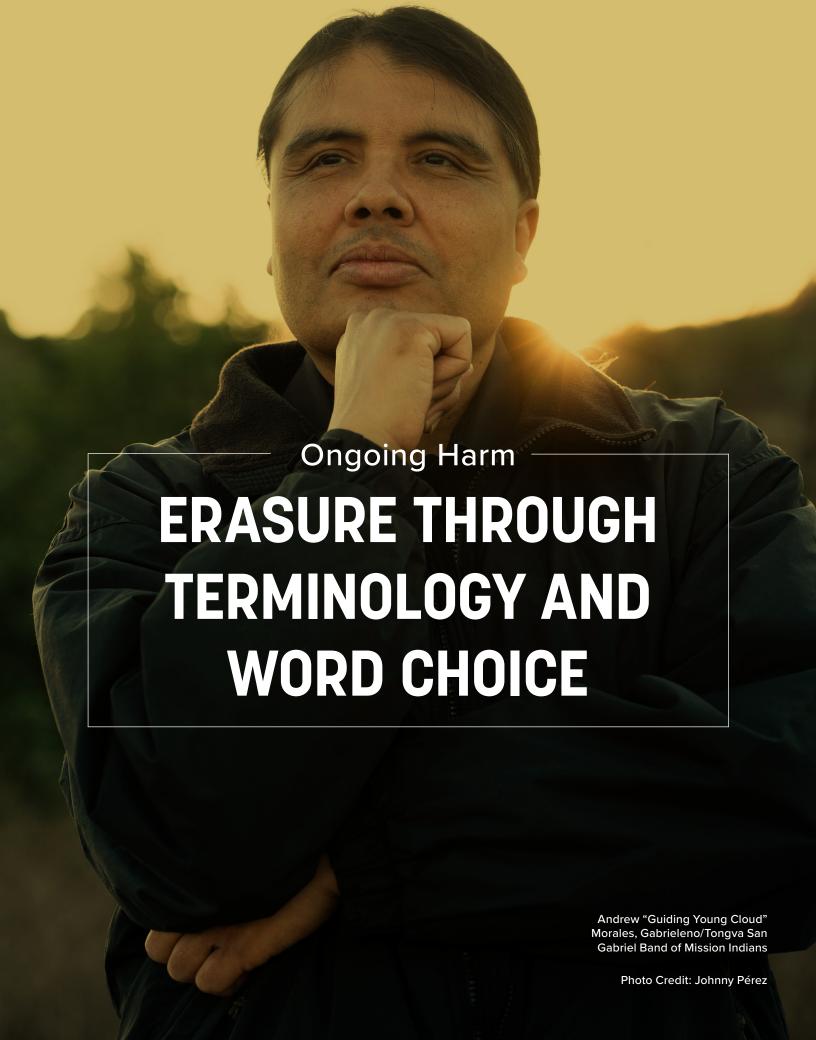
First Peoples are a vital part of the greater Los Angeles County community today and into the future. Local Tribes are still here, and they have not left their ancestral lands despite centuries of harm and systemic oppression.


One Tribal representative shared that school children being taught the "This Land is Your Land" song exemplifies how the County's education system erases Native American history from the start. Others noted the past tense language used to describe Tribes also causes erasure.

Tribal representatives shared that the County could play an important role in addressing data collection and reporting issues as related to local Tribes. One Tribal representative said it is important to have accurate data collection and reporting because this impacts the financial resources received. Another Tribal representative shared that it would be useful if the County could collect information on the entirety of the Native American and urban Indigenous population in the region, as well as desegregated by Tribe.

### **RECOMMENDED ACTIONS**

- PRESENT TENSE LANGUAGE SHOULD BE USED WHEN REFERRING TO TRIBES in all County communications. Signage on County property should also be in present tense and the County should provide literature on local Tribes as they exist today.
- DEVELOP CLEAR PROCESS FOR WORKING WITH NON-FEDERALLY RECOGNIZED
  TRIBES. The County has the power to empower Tribes without federal
  recognition. A clear process would ensure local Tribes without federal
  recognition are treated respectfully and that their input is valued.
- INCLUDE LOCAL TRIBES IN COUNTY DATA SETS. This process should be
  designed in partnership with the local Tribal governments, so as not
  give other people, such as consultants or contractors, the power to say
  who owns it.
- BALANCE THE TIME/RESOURCES OF THE TRIBES WITH ACTIVE
   PARTICIPATION AND INCLUSION. Extending the invite to Tribes to
   participate in both planning efforts and public facing efforts. It will be
   up to the Tribes to say when it is appropriate to participate and at what
   level to participate







Frank Martinez, Tribal Elder Cultural Resources, San Fernando Band of Mission Indians, and Ellie Morales Recalde, Jr. Tribal Member, Gabrieleno/ Tongva San Gabriel Band of Mission Indians

Photo Credit: Johnny Pérez

### "WE NEED THE COUNTY TO GO PAST BEING AN ALLY AND BE AN ADVOCATE FOR US."

Kimberly Morales-Johnson,Gabrieleno/Tongva San GabrielBand of Mission Indians

In the County's efforts to be more inclusive, the First Peoples of the County have often been erased. Language and word choice have tremendous power and can cause harm if used incorrectly or interchangeably.

### **RECOMMENDED ACTIONS**

- In partnership with local Tribes and the urban Native
  American and Indigenous population, DEVELOP A LIST
  OF TERMS AND DEFINITIONS THAT SHOULD BE USED
  CONSISTENTLY COUNTYWIDE, such as in all communications,
  Board motions, trainings, and educational materials.
- USE WHATEVER NAMING CONVENTION A TRIBE WANTS TO
   USE, even if there is not consistent with naming formats
   across all tribal names. When it comes to the different
   spellings and naming conventions, the County should focus
   on making additional context and histories available to
   explain the different spellings.



## WE MUST GO FURTHER.

As the County prioritizes inclusivity and centers historically excluded voices, it also needs to now, more than ever, ground this work in truth.



- Board Motion by Supervisors Hilda L. Solis and Janice Hahn, July 13, 2021



Gabrielino Tongva Indians of California Tribal members pose at Clara Basin (Henninger Flats).

Tribal members from left to right:

Chris Dorame Seriana Dorame Mercedes Dorame Adrienne Kinsella Imogen Reid Dorame Jacob Dorame Tribal Chair, Robert Dorame George Dorame, Elder Mat Dorame Dora Dorame, Elder Jon Dorame Julias Jacques Katie Dorame River Garza Demetria Dorame **Christina Conley** Clare Conley Cole Conley

Photo Credit: Josef Jacques

With this work, the County has taken significant steps toward acknowledgment of First Peoples, the land, and of harms. But acknowledgment without action is an empty gesture, self-serving, and more in line with the broken promises and treaties of the past than of the County's current commitment to meaningfully address injustice.

These actions will likely not come without push back as these topics can often bring up animosity toward Native Peoples. This animosity comes not only from white people but also from people from other ethnic backgrounds. In a resource shared by on Tribal representative early in the process, author and lecturer Dina Gilio-Whitaker defines this as "settler fragility."

"LIKE WHITE FRAGILITY, SETTLER FRAGILITY IS THE INABILITY
TO TALK ABOUT UNEARNED PRIVILEGE—IN THIS CASE, THE PRIVILEGE
OF LIVING ON LANDS THAT WERE TAKEN IN THE NAME OF DEMOCRACY
THROUGH PROFOUND VIOLENCE AND INJUSTICE."

But without action, these gestures shift the onus of action back onto local Tribes, which have already been working for centuries to reclaim what was stolen and is still being taken. Exploring and undertaking the actions outlined in this report will keep the County accountable and build trust. As some of the action steps outlined in this report are long-term actions, the County should also commit to following up with the Tribal representatives who participated in this process on a regular basis, outlining the progress that has been made.

### Alvitre, Cindi

2005 Moving into the mainstream. *Convergence* (Winter): 6-10.

### Los Angeles Times

1932 The mysterious children's graves on Catalina isle. *Los Angeles Times*, Nov. 6, page J5.

1889 Archaeological: Relics of the Oriental Races of Catalina. *Los Angeles Times* Aug. 25.

### **Anonymous**

Then there were Indians. *Los Angeles Herald*. 15 November, page 4, column 4.

The Aborigines of Southern California. *Los Angeles Times*. Aug. 15, page 2. ProQuest Historical Newspapers: Los Angeles Times (1881-1989).

1899 Catalina Island: More Indian relics
Unearthed. Los Angeles Times. March 29,
page 15. Bancroft, Hubert

1901 Relics of a Pre-historic Race. *Corona Currier.* Nov. 22.

1902 Santa Catalina Island: Skeletons Unearthed.

Los Angeles Times Mar. 4, page 11. ProQuest
Historical Newspapers: Los Angeles Times
(1881-1989)

1926 Catalina's museum walls lined with Indian bones, relics of long-lost. *Los Angeles Times*. Jan. 10, page B3.

2005: The Year in Review Part I January-June. *Catalina Islander* Dec. 30.

### Archibald, Robert

1978 The Economic Aspects of the California Missions. Washington, DC: Academy of American Franciscan History.

### Arnold, J.E.

1992 Complex hunter-gatherer-fishers of prehistoric California: chiefs, specialists, and maritime adaptations of the Channel Islands. *American Antiquity*, 57: 60-84.

Arnold, Jeanne E. and Julienne Bernard

2005 Negotiating the coasts: status and the evolution of boat technology in California. *World Archaeology* 37(1): 109–131

Arnold, Jeanne E., Michael R. Walsh, and Sandra E. Hollimon

2004 The Archaeology of California. *Journal of Archaeological Research*, 12 (1): 1-73.

### Baldwin, A.L.

1904 Appendix 9: Triangulation in California, Part I. pp 489-In

### Bancroft, Hubert Howe

The Works of Hubert Howe Bancroft, Vol. XIX. *History of California, Volume II, 1801-1824*. San Francisco: The History Company.

### Bean, L.J. and S. Brakke Vane, eds.

1978 Persistence and Power: A Study of Native
American Peoples in the Sonoran Desert
and the Devers-Palo Verde High Voltage
Transmission Line. Submitted to Southern
California Edison by Cultural Systems
Research, Menlo Park, California.

### Bleitz-Sanburg, D.E.

1987 The Changing Exploitation of Mammalian and Avian Food Resources at SNI-11. Master's thesis, Department of Anthropology, California State University, Los Angeles.

### Bleitz, D.E., and Salls, R.A.

1993 A prehistoric fishing kit from San Clemente Island, California. In Hochberg, F. G. (ed.), Third California Islands Symposium: Recent Advances in Research on the California Islands, Santa Barbara Museum of Natural History, Santa Barbara, CA, pp. 537–549.

### Boas, Franz

1896 Anthropometrical Observations and the Mission Indians of Southern California.

Proceedings of the American Association for the Advance of Science for 1895: 261-269

Bohannon, Robert G. and Carol Reiss

1975 Preliminary Geologic Map of Santa Catalina Island

Boundy-Sanders, Susan Q., John G. Vedder

1987 Christopher O. Sanders and David G. Howell Miocene Geologic History of Eastern Santa Catalina Island, California, pp. 3-14.

Boxt, Matthew and Brian Dillon

2013 Prehistoric Pottery of Coastal Los Angeles County. *Pacific Coast Archaeological Society Quarterly* 47(3&4): 45-87).

Byrd, Brian and L. Mark Raab

2007 Prehistory of the Southern Bight: Models for a New Millennium. In *California Prehistory*, pp 215-227. Terry Jones and Kathryn Klar (eds.). New York: Alta Mira.

### Carr, Lucien

1879 Observation of the Crania from the Santa Barbara Islands. In Report Upon United States Geographical Surveys West of the One Hundredth Meridian: Vol. VII-Archæology, G. Wheeler, A.A. Humphreys, and H. Wright, eds., pp277-292. Washington, DC: Government Printing Office.

1880 Measurements of Crania from California Twelfth Annual Report of the Peabody Museum of American Archaeology and Ethnology 2(3)497-505.

### Champagne, D.

Coalition of Lineages: The Fernandeño
 Tataviam Band of Mission Indians.

 University of Arizona Press.

### Collins, P.W.

1991. Interaction between island foxes (Urocyon littoralis) and Indians on islands off the coast of southern California: I. Morphologic and archaeological evidence of human assisted dispersal. *Journal of Ethnobiology* 11: 51–81.

### Corle, Edwin

1949 The Royal Highway. New York: Bobbs-Merrill Copman, Inc.

### Daily, Marla

2014 ELMS, Harry M. A. Islapedia. http://islapedia.com/index.php?title=ELMS,\_Harry\_M.\_A. Accessed August 8. 2014.

Department of the Interior, National Park Service
2002 Notice of inventory completion for Native
American human remains and associated
funerary objects in the possession of
California State University, Long Beach,
Long Beach, CA. Federal Register 67(176):
57621.

2004 Notice of inventory completion: U.S.
Department of Agriculture, Forest Service,
Angeles National Forest, Arcadia, CA.
Federal Register 69(225): 68159-68160.

### Dobyns, H.F.

1984 Trade Centers: The Concept and a Rancherian Culture Area Example. *American Indian Culture and Research Journal* 8(1): 23-35.

### Drover, Christopher E.

1971 Three Fired-Clay Figurines from 4~ORA-64, Orange County, California. *Pacific Coast Archaeological Society Quarterly* 7(4): 45-49.

1975 Early Ceramic from Southern California. *Journal of California Anthropology* 2(1): 1 0
1-107.

Drover, Chris E., Henry C. Koerper, and Paul Langenwalter II

1983 Early Holocene Human Adaptation on the Southern California Coast: A Summary Report of Investigations at the Irvine Site (CA-ORA-64), Newport Bay, Orange County, California Pacific Coast Archaeological Society Quarterly 19(3&4): 1-84.

Drover, Christopher E., R. E. Taylor, Thomas Cairns, and Jonathon E. Ericson

1979 Thermoluminescence Determinations on Early Ceramic Materials from Coastal Southern California. *American Antiquity* 44(2): 285-292.

Eddy, John Jeremiah

2013 The Early Middle Period Stone Bead Interdependence Network. Unpublished Masters Thesis, California State University, Northridge.

Eshleman, Jason and David Glenn Smith

2007 Prehistoric Mitochondrial DNA and
Population Movement. In T. Jones and K.
Klar, eds., California Prehistory Colonization,
Culture and Complexity pp. 291-298. United
Kingdom: Altamira Press

Erlandson, Jon M., Graham, Michael H., Bourque, Bruce J., Corbett, Debra, Estes, James A. and Steneck, Robert S.

2007 The Kelp Highway Hypothesis: Marine Ecology, the Coastal Migration Theory, and the Peopling of the Americas, *The Journal of Island and Coastal Archaeology*, 2: 2, 161-174

Erlandson, Jon, Douglass J. Kennett, Lynn Ingram, Daniel Guthrie, Don P. Morris, Mark A. Tveskov,' G. James West and Phillip L. Walker

1996 An Archaeological and Paleontological Chronology for Daisy Cave(CA-SMI-261), San Miguel Island, California. *Radiocarbon*, 38 (2):355–373.

Erlandson, Jon M., Torben C. Rick, Terry Jones and Judy Porcasi

One If by Land, Two If by Sea: Who Were the First Califonias? In California Prehistory.
 Terry Jones and Kathryn Klar eds. pp.5362.
 New York: Alta Mira Press

Erlandson, Jon M., Torben C. Rick, Todd J. Braje, Molly Casperson, Brendan Culleton, Brian Fulfrost, Tracy Garcia, Daniel A. Guthrie, Nicholas Jew, Douglas J. Kennett, Madonna L. Moss, Leslie Reeder, Craig Skinner, Jack Watts, Lauren Willis

2011 Paleoindian Seafaring, Maritime
Technologies, and Coastal Foraging on
California's Channel Islands, *Science* (331)
6021:1181-1185.

Fernandeño Tataviam Band of Mission Indians

- 2021 (December 8). History. AcknowledgeRent Los Angeles. Retrieved December 15, 2022, from https://www.acknowledgerent.org/history/
- 2021 (December 8). Purpose. AcknowledgeRent Los Angeles. Retrieved December 15, 2022, from https://www.acknowledgerent.org/ purpose/
- 2021 (December 8). FAQs. AcknowledgeRent Los Angeles. Retrieved December 15, 2022, from https://www.acknowledgerent.org/faqs/

Finnerty, W.P., D.A. Decker, N.N. Leonard III, T.F. King, C.D. King, and L.B. King

1970 Community structure and trade at Isthmus
Cove: A salvage excavation on Catalina
Island. Pacific Coast Archaeological Society
Occasional Papers No. 1. Fitzgerald,
Richard, Terry L. Jones, and Adella Schroth

2005 Ancient long-distance trade in Western
North America: new AMS radiocarbon
dates from Southern California. *Journal of Archaeological Science* 32 (2005) 423–434.

### Gaal, Robert Arthur Paul

Marine Geology of the Santa Catalina BasinArea, California. Unpublished dissertation.University of Southern California.

### Gatschet, Albert S.

Appendix: Linguistics. In Report Upon
 United States Geographical Surveys West of
 the One Hundredth Meridian: Archæology,
 G. Wheeler, A.A. Humphreys, and H.
 Wright, eds., pp. 399-485. Washington, DC:
 Government Printing Office.

### Gates, Michael McGuirt, and Melissa Mourkas Thomas

2013 Palen Solar Generating System Final
Assessment – Part B: Cultural Resources
Section, http://docketpublic.energy.
ca.gov/PublicDocuments/09-AFC-07C/
TN200564\_20130923T153458\_Palen\_
Solar\_Electric\_Generating\_System\_
Final\_Staff\_Assessment.pdf, accessed
March 13, 2014.

### Gifford, Edward Winslow

1926a Californian Anthropometry. University of California Publications in American Archaeology and Ethnology 22(2): 217-390

1926b California Indian Physical Types. *Natural History* 26(1): 50-60

### Gill, Kristina

2013 Paleoethnobotanical Investigations on the Channel Islands. In *California's Channel Islands: The Archaeology of Human-Environment Interactions*, pp. 113-136. C.S. Jazwa and J.E. Perry, eds. Salt Lake City: University of Utah Press.

### Gilio-Whitaker, Dina

2018 Settler Fragility: Why Settler Privilege Is
So Hard to Talk About. Beacon Broadside:
A Project of Beacon Press, Nov. 14, 2018,
https://www.beaconbroadside.com/
broadside/2018/11/settler-fragility-whysettler-privilege-is-so-hard-to-talk-about.
html

### Gilreath, Amy

2007 Rock Art in the Golden State: Pictographs and Petroglyphs, Portable and Panoramic. T.
 Jones and K. Klar, eds., California Prehistory Colonization, Culture and Complexity pp.
 291-298. United Kingdom: Altamira Press.

### Glassow, M.A.

1980 Recent Developments in the Archaeology of the Channel Islands. In The California Islands: Proceedings of a Multidisciplinary Symposium, edited by D. M. Power, pp. 79-99. Santa Barbara Museum of Natural History, Santa Barbara.

### Gnerre, Sam

2010 Augustus W. Timms. *Daily Breeze*. Sept. 15. http://blogs.dailybreeze.com/ history/2010/09/15/augustus-w-timms/. Accessed July 2, 2014.

### Gust, Sherri

Appendix D: Analysis of Human Remains. In
 An Investigation of Human Skeletal Remains.
 Treatment of Historic Properties Discovered
 During the Alameda Corridor Project.
 Prepared for Alameda Corridor Transportation
 Authority. Prepared by Cogstone Resource
 Management, Inc. for Applied EarthWorks, Inc.

### Hale, Horatio

1846 United States Exploring Expedition During the Years 1838, 1839, 1810, 1811, 1812. Under the Command of Charles Wilkes, U.S.N. *Ethnography and Philology*. Philadelphia: Lea and Blanchard.

### Hammer, Steven

1968 William Wrigley, Jr.'s Santa Catalina Island 191-1932. Unpublished manuscript in the San Pedro Historical Society Archives.

### Holder, Charles

1901 An isle of summer, Santa Catalina; its history, climate, sports and antiquities. Los Angeles: R.Y. McBride.

1910 The Channel Islands of California. Chicago:A.C. McClurg & Co.

House of Representatives of the United States
1877 Appendices of the report of the chief of engineers. In *Report of the Secretary of War. Volume II Part III.* Washington, DC: Government Printing Office.

### Howard, V.

2002 Santa Catalina's Soapstone Vessels:
Production Dynamics. In Proceedings of the
Fifth California Islands Symposium, edited
by D. R. Browne, Mitchell, K. L., and Chaney,
H. W., pp. 598-606. U. S. Department of the
Interior, Washington, DC.

### Hudson Travis and Thomas Blackburn

1982 The Material Culture of the Chumash Interaction Sphere, Vol. I: Food Procurement and Transportation. Los Altos: Bellena Press.

1983 The Material Culture of the Chumash Interaction Sphere, Vol. II: Food Preparation and Shelter. Bellena Press/Santa Barbara Museum of Natural History.

1985 The Material Culture of the Chumash Interaction Sphere, Volume III: Clothing, Ornamentation, and Grooming. Bellena Press/ Santa Barbara Museum of Natural History.

1986 The Material Culture of the Chumash
Interaction Sphere, Vol. IV: Ceremonial
Paraphernalia, Games, and Amusements.
Bellena Press/Santa Barbara Museum of
Natural History.

### James, George Wharton

The Old Franciscan Missions Of California.
The Project Gutenberg. http://www.
gutenberg.org/files/13854/13854-h/13854-h.
htm. Accessed October 20, 2014.

### Jepson, Herbaria

2014 Quercus ×macdonaldii Greene (MacDonald Oak). http://ucjeps.berkeley.edu/cgi-bin/get\_IJM.pl?tid=76906. Accessed October 5, 2014.

Johnson, John R., Thomas W. Stafford, Jr., Henry O. Ajie, and Don P. Morris

2002 ARLINGTON SPRINGS REVISITED. In Proceeding of the Fifth California Islands Symposium, D.R. Brown, K.L. Mitchell and H. W. Chaney, eds., pp. 541-545. Santa Barbara Museum of Natural History, Santa Barbara, California.

### Jurmain, C.K. and W. McCawley

2009 Oh My Ancestor: Recognition and Renewal for the Gabrielino-Tongva People of the Los Angeles Area. Berkeley, CA: Heyday Books.

Kaplan, Susan and Kristin Barsness, eds.

1986 Raven's Journey: The World of Alaska's Native People. Philadelphia: University Museum Publications.

Kelsey, Harry

2004 *Discovering Cabrillo*. Altadena, California: Liber Apertus Press.

Kerr, S. and G.M. Hawley

2002 Population replacement in the southern Channel Islands: New evidence from San Nicholas Island. Proceedings of the Fifth California Island Symposium: 546-554. Santa Barbara: Santa Barbara Museum of Natural History.

King, Chester and Jeff Parsons

2014 Draft Chapters 1-6. Santa Monica Mountains National Recreation Area Report. Sent via email on June 4, 2014. In possession of D. Martinez.

2014 Draft Chapter 7 Sequence of Artifacts. Santa Monica Mountains National Recreation Area Report. Sent via email 2006. In possession of D. Martinez.

King, Chester

2001 Early Southern California. In Encyclopedia of Prehistory: Volume 6: North America Peter N. Peregrine and Melvin Ember (eds), pp. 144-157.

1990 Evolution of Chumash Society: A
Comparative Study of Artifacts Used for
Social System Maintenance in the Santa
Barbara Channel Region Before A.D. 1804.
(Revision of 1982 dissertation). In, Evolution
of North American Indians [series], edited
by D. H. Thomas. Garland Publishing, Inc.,
New York.

King, L.B.

1982 The Medea Creek Cemetery (LAn-243):
Late Inland Patterns of Social Organization,
Exchange, and Warfare. Unpublished Ph.D.
Dissertation, University of California, Los
Angeles.

Kroeber, A.L.

1925 Handbook of the Indians of California.
Washington, DC: Bureau of American
Ethnology.

Koerper, Henry C. and Paul Chace
1995 Heizer, Strandt, and the Effigy Controversy

Journal of California and Great Basin

Anthropology, 17(2): 280-284.

Koerper, H. C., Mason, R. D., and Peterson, M. L.

2002 Complexity, demography, and change in
Late Holocene Orange County. In Erlandson,
J. M., and Jones, T. L. (eds.), Catalysts to
Complexity: Late Holocene Societies of the
California Coast, Perspectives in California
Archaeology, Vol. 6, Cotsen Institute of
Archaeology, University of California, Los

Kroerper and Strudwick

Angeles, pp. 63-81.

2006 Native Employment of Mineral Pigments with Special Reference to a Galena Manuport from an Orange County Rock Art Site. Pacific Coast Archaeological Society Quarterly 38(4):1-19.

Larsen, C.S.

1997 Bioarchaeology: Interpreting Behavior from the Human Skeleton. Cambridge, Cambridge University Press.

Legg, Mark, Paul Davis and Eldon Garth

2004 Geology and Tectonics of Santa Catalina
Island and the California Continental
Borderland. South Coast Geological Society
Annual Field Trip handbook No. 21-2004.

### Legler, W.C.

1977 Description, Analysis and Origin of Crania from the Catalina Island Museum Society Collection. Unpublished masters thesis.

Department of Anthropology, California State University, Long Beach.

### Lepowsky, Maria

2004 Indian Revolts and Cargo Cults. In Reassessing Revitalization Movements:
Perspectives from North America and the Pacific Islands., Michael Eugene Harkin (ed.).
P. 1-60.

### Leonard III, N.N.

1976 Archaeological Element for the
Conservation and Recreation Plan for Santa
Catalina Island. Phase I: The Data Base.
Submitted to the Center of Natural Areas.
Copies available at the California South
Central Coastal Information Center.

### Liddell, Chuck

2012a "CATALINA REDISCOVERED", 1889. Email sent to D. Martinez on November 19, 2012.
2012b "CATALINA REDISCOVERED", 1888. Email sent to D. Martinez on November 19, 2012.
2012c "CATALINA REDISCOVERED", 1887. Email sent to D. Martinez on November 19, 2012.

### Lippencott, J.B.

1923 Report on Water Supply and Plan of Development for Avalon- Catalina Island July 1923. Unpublished Manuscript. In possession of D. Martinez.

Mandryk, Carole A. S., Heiner Josenhans, Daryl W. Fedje, and Rolf W. Mathewes

2001 Late Quaternary paleoenvironments of Northwestern North America: implications for inland versus coastal migration routes. *Quaternary Science Reviews* 20(1-3): 301-314.

### Marquez, Letisia

2014 UCLA linguist, Gabrielino-Tongva Indians use social media to revive extinct language. http://newsroom.ucla.edu/stories/ucla-linguist-gabrieleno-tongva-indians-use-social-media-to-revive-extinct-language. Accessed October 5, 2014.

### Martinez, D.R.

2006 Overcoming hindrances to our enduring responsibility to the ancestors: Protecting traditional cultural places. (Special Issue: Decolonizing Archaeology.) *American Indian Quarterly* 30(3): 486-503.

2010a (Re)searching for ancestors through archaeology. In *Being and Becoming Indigenous Archaeologists*, George Nicolas, ed., 210-221. Maryland: AltaMira Press.

2010b The Shoshonean Wedge should only be the name of a shoe: The Wedge theory and its effects on Tongva history and identity.

Paper presented at the Society for American Archaeology, April 17, 2010.

2012 A land of archaeologists: Archaeology with native Californians. In *California:*Contemporary Issues in Archaeology, T.

Jones and J. Perry, eds., 355-367. Walnut Creek, CA: Left Coast Press.

### Martinez, D.R. and W. Teeter

In press Ho'eexokre 'eyookuuka'ro "We're working with each other": The Pimu Catalina Island Project. Society for American Archaeology Archaeological Record.

Martinez, D.R., W. Teeter, and K. Kennedy-Richardson
2014 Returning the tataayiyam honuuka'
(Ancestors) to the Correct Home: The
Importance of Background Investigations for
NAGPRA Claims. *Curator* 57(2):199-211.

Martz, Patricia

1994 A Research Design for Prehistoric
Archaeological Sites San Nicolas Island,
California. Naval Air Weapons Station Point
Mugu.

McCawley, W.

1996 The First Angelinos: The Gabrielino Indians of Los Angeles. Banning, CA: Malki Museum Press.

2002 A Tale of Two Cultures. In Islanders and Mainlanders: Prehistoric Context for the Southern California Bight, edited by J. Altschul and D. Grenda, pp. 41-66. SRI Press, Tucson.

Meighan, C.W.

1959 The little harbor site, Catalina Island: An example of ecological interpretations in archaeology. *American Antiquity* 24(4): 383–405.

Meighan, C.W. & Sheldon Rootenberg 1957 A Prehistoric Miner's Camp on Catalina Island. *Masterkey* 31:176-184.

National Museum of the American Indian
2009 Catalina inventory sent to D. Martinez,
January 15, 2009. In the possession of the
authors.

Nicholas, G.

2008 Native peoples and archaeology. In Encyclopedia of Archaeology, D. Pearsall, ed., volume 3: 1660-1669. New York: Academic Press.

Nicholas, G. and T. Andrews

1997 Indigenous archaeology in a post-modern world. In At A Crossroads: Archaeology and First Peoples in Canada, G. Nicholas and T. Andrews, eds., 1–18. Burnaby: SFU Archaeology Press. Milliken, Randall and William Hildebrandt

1997 Assessment of Archaeological resources at the Rancho Los Alamitos Historic Ranch and Gardens. Prepared for the Rancho Los Alamitos Foundation. Prepared by Far Western Anthropological Research Group, Inc.

Patencio, Chief Francisco (as told to Margaret Boynton)
1943 Stories and Legends of the Palm Springs
Indians. Palm Springs, CA: Palm Springs
Desert Museum.

Ogden, Adele

1975 The California Sea Otter Trade, 1784-1848.

Office of Federal Acknowledgment

2013 List of Petitioners. http://www.bia.gov/cs/groups/xofa/documents/text/idc1-024418.pdf. Accessed February 1, 2015.

Overholt, A.

1930 Giant white Indian race stirs scientific research. Los Angeles Times, Jan. 26, page F6.

Porcasi, Judith

1998 Middle Holocene Ceramic technology on the Southern California Coast: New Evidence from Little Harbor Santa Catalina Island. *Journal of California and Great Basin Anthropology* 20(2): 270-285, 1999, pp. 580-589.

 Updating Prehistoric Maritime Subsistence at Little Harbor, Santa Catalina Island, California. Proceeding of the Fifth California Islands
 Symposium. Santa Barbara Museum of Natural History, 1999. Pp 580-589. U.S. Department of the Interior, Minerals Management Service.

Porcasi, Judith F. and Harumi Fujita

2000 The Dolphin Hunters: A Specialized
Prehistoric Maritime Adaptation in the
Southern California Channel Islands and Baja
California. American Antiquity, 65(3), 2000,
pp. 543-566.

Posadas, Lylliam, Wendy Teeter, Desiree Martinez, and Karimah O. Kennedy Richardson

2011 Less is More: Multicomponent Community Space on Pimu Catalina Island. Poster presented at the 76th annual Society of American Archaeology Conference, Sacramento, California. April 1, 2011.

Raab, L. Mark and William J. Howard

2002 Modeling cultural connections between
the southern Channel Islands and western
United States: The Middle Holocene
distribution of Olivella grooved rectangle
beads. In The Fifth California Islands

Raab, Mark, Katherine Bradford, Judith F. Porcasi,

Symposium, pp 590-597.

and William J. Howard

1995 Return to Little Harbor, Santa Catalina Island, California: A Critique of the Marine Paleotemperature Model. *American Antiquity* 60 (2): 287-308.

Railroad Commission of the State of California

1920 Decision No.6665. In the Matter of the
Application of Wilmington Transportation
Company for an Order Authorizing it to Sell
a Fresh and Salt Water Plant and System
and Electric Light Plant and System to the
City of Avalon and of the City of Avalon
to Purchase Said Property. Decisions of
the Railroad Commission of the State of
California, Volume 17 275-276. Sacramento:
California State Printing Office.

### Reddy, Seetha

2006 Archaeological Survey of Ben Weston
Beach Access Road, Santa Catalina Island,
California. Statistical Research, Inc. Ms.
prepared for Catalina Island Conservancy,
on file at the South Central Coastal
Information Center.

Reichs, Kathleen J.

1986 Forensic Osteology, Advances in the Identification of Human Remains.
 Springfield: Charles C Thomas Publisher

### Reid, Hugo

1968 The Indians of Los Angeles County: Hugo Reid's Letters of 1852. With comments by Robert F. Heizer. Los Angeles: Southwest Museum.

### Reinman, F. and H. Eberhart

1980 Test excavations at the Ripper's Cove site, SCal-26. *Pacific Coast Archaeological* Society Quarterly 16(1 and 2): 61-105.

### Robinson, John W.

Los Angeles in Civil War Days, 1860-1865.Los Angeles: Dawson's Book Shop.

### Robinson, W.W.

1952 The Indians of Los Angeles. Story of the Liquidation of a people. Los Angeles: Glen Dawson.

1938 The Indians of Los Angeles: As Revealed by the Los Angeles City Archives. *The Quarterly: Historical Society of Southern California*, Vol. 20(4):156-172

### Robinson, William Wilcox

1979 Land in California. Рипол Классик.

Rosenthal, E.J., S.L. Williams, M. Roeder, W. Bonner, and I. Strudwick

The Bulrush Canyon project: Excavations at Bulrush Canyon site (Scal-137) and Camp Cactus Road site, Santa Catalina Island.

Pacific Coast Archaeological Society

Quarterly 24(2 and 3).

### Rowland, Stephen

1984 Geology of Santa Catalina Island.
Department of Conservation, Division of
Mines and Geology pp. 239-251.

### Rozaire, C.E.

1967 Archaeological considerations regarding the Southern California Islands. In: R.N. Philbrick (Ed.), Proceedings of the Symposium on the Biology of the California Islands, Santa Barbara Botanical Gardens, Inc, Santa Barbara, pp. 327–336.

Schoenherr, A.A., C.R. Feldmeth, and M.J. Emerson 1999 Natural History of the Islands of California. University of California Press, Berkeley.

### Salls, R.A.

1988 Prehistoric Fisheries of the California
Bight. Ph.D. dissertation, Department of
Anthropology, University of California,
Los Angeles.

### Tartaglia, L.J.

1976 Prehistoric Maritime Adaptations in Southern California. Ph.D. dissertation, Department of Anthropology, University of California, Los Angeles.

Torben C. Rick, T. Scott Sillett, Cameron K. Ghalambor, Courtney A. Hofman, Katherine Ralls, R. Scott Anderson, Christina L. Boser, Todd J. Braje, Daniel R. Cayan, R. Terry Chesser, Paul W. Collins, Jon M. Erlandson, Kate R. Faulkner, Robert Fleischer, W. Chris Funk, Russell Galipeau, Ann Huston, Julie King, Lyndal Laughrin, Jesus Maldonado, Kathryn Mceachern, Daniel R. Muhs, Seth D. Newsome, Leslie Reedermyers, Christopher Still, And Scott A. Morrison 2014 Ecological Change on California's Channel Islands from the Pleistocene to the Anthropocene BioScience (August 2014) 64

(8): 680-692.

### Sahagun, L.

2012 Bones flesh out an island's history: Files of man who dug up Indian skeletons could change views of early Catalina life. Los Angeles Times April 02, column 1.

### Schumacher, P.

1877a Method and manufacture of several articles by the former inhabitants of Southern California. In *Peabody Museum 11th Annual Report*, VII: 258-268. Cambridge, MA: Peabody Museum Press.

1877b Researches in the Kokkenmoddings and graves of a former population of the Santa Barbara Islands and the adjacent mainland. Bulletin of the United States Geological and Geographical Survey of the Territories. F.V. Hayden. Washington: Government Printing Office.

1878 Ancient olla manufactory of Santa Catalina Island, California. *American Naturalist* 12(9):v629.

1879 The method and manufacture of soapstone pots. In Report Upon United States Geographical Surveys West of the One Hundredth Meridian: Archæology, G. Wheeler, A.A. Humphreys, and H. Wright, eds., pp. 117-121. Washington, DC: Government Printing Office.

### Schwartz, S.J. and P.C. Martz

1992 An Overview of the Archaeology of San Nicolas Island, Southern California. *Pacific Coast Archaeological Society Quarterly*, 28 (4): 46–75.

### Señor X

1895 Sporting Life at Catalina. Los Angeles Herald. Aug. 4, page 21, column 4.

### Shipek, F.

1987 Pushed into the Rocks: Southern California Indian Land Tenure, 1769-1986. Lincoln: University of Nebraska Press.

Sholts, Sabrina B., Anna F. Clement, and Margaret Clegg
2010 An investigation of European skeletal
remains buried on San Nicolas Island,
California: New insights into early European
contact with native Californian populations.

American Journal of Physical Anthropology.

### Sitton, Tom

 2010 Grand Ventures: The Banning Family and the Shaping of Southern California. San Marino, California: Huntington Library.

### Smithsonian Museum

2011 Smithsonian Scrapbook: Letters, Diaries, and Photographs from the Smithsonian Archives. Accessed Oct. 5, 2011 at http://siarchives.si.edu/history/exhibits/documents/dall.htm.

### **Smithsonian Institution**

1903 Appendix I: Report of the United States
National Museum. In Annual Report of
the Board of Regents of the Smithsonian
Institution. Washington: Government Printing
Office, pp. 29-38. https://archive.org/stream/
annualreportofbo1899smitfo#page/28/
mode/2up/search/catalina. Accessed
January 10, 2014.

Spain, Consejo de Indias (Spain), and Spain
1841 Tribunal Supremo. Recopilacion de leyes de
los reinos de las Indias. Vol. 3. Boix.

### Strudwick, I.H.

2013 Reestablishing the Locale of California's First
American-Designated Place Name on Santa
Catalina Island. Presented at the 8th California
Islands Symposium Ventura, California
October 23, 2012 (Revised April 2013)

Strudwick, I.H., R. McLean, J. Michalsky, B. Smith, and J.E. Baumann

2007 A Glimpse of the Past on Pimu: Cultural
Resource Survey, Santa Catalina Island, Los
Angeles County, California. LSA Associates.
Submitted to Southern California Edison.
Copy available at the South Central Coastal
Information Center.

### Sutton, M.Q.

2009 People and language, defining the Takic expansion into Southern California. Pacific Coast Archaeological Society Quarterly 41(2 and 3): 31-93.

### Sutton, Mark

2010 The Del Rey Tradition and Its Place in the Prehistory of Southern California Pacific Coast. Archaeological Society Quarterly, 44(2): 1-54.

### Teeter, W.G., and D.R. Martinez

2009 Native American perspectives of California archaeology. In *Archaeology in America Encyclopedia*, L.S. Cordell, K. Lightfoot, F. McManamon, and G. Milner, eds., 20-26. Santa Barbara: Greenwood Publishing Group.

Teeter, W.G., D.R. Martinez, K. Kennedy-Richardson
2013 Cultural landscapes of Catalina Island.
In California's Channel Islands: The
Archaeology of Human-Environment
Interactions, C.S. Jazwa and J.E. Perry, eds.
Salt Lake City: University of Utah Press.

### United States of America Census Bureau

2013a "Table 19. American Indian and Alaska Native Population by Tribe for California: 2010". http://www.census.gov/population/ www/cen2010/cph-t/t-6tables/TABLE%20 (19).xlsx. Accessed May 9, 2014.

2013b "Table 1. American Indian and Alaska Native Population by Tribe1 for the United States: 2010", available at: http://www.census.gov/population/www/cen2010/cph-t/t-6tables/TABLE%20(1).xlsx. Accessed May 9, 2014.

Vizcaíno, Fr. Juan

1959 The Sea Diary of Fr. Juan Vizcaíno to Alta California, 1769. Los Angeles: Glen Dawson.

Vedder, J.G., D.G. Howell and J.A. Forman

1979 Miocene Strata and Their Relation to Other
Rocks Santa Catalina Island, California.
Cenozoic Geology of the Western United
States, Pacific Coast Paleogeography
Symposium 3, Society of Economic
Paleontologists and Mineralogists,
pp. 239-256.

### Vellanoweth, R.L.

1998 Earliest island fox remains on the southern Channel Islands: Evidence from San Nicolas Island, California. *Journal of California and Great Basin Anthropology* 20: 100–108.

2001 AMS Radiocarbon Dating and Shell Bead Chronologies: Middle Holocene Trade and Interaction in Western North America. *Journal* of Archaeological Science 28 (9): 941–950.

### Wallace, Walter

1955 A Suggested Chronology for Southern California Coastal Archaeology. *American Antiquity* 11:214-230.

1978 Post-Pleistocene Archaeology, 9000 to 2000 BC. In R. Heizer ed., Handbook of North American Indians, Vol. 8, California, pp. 25-37. Washington, D.C.: Smithsonian Institution Press.

### Warner, J.J.

1894 Catalina's Lost Tribe. *Los Angeles Herald.* Dec. 25, page 11, column 7.

### Warren, Claude N.

1968 Cultural Tradition and Ecological Adaptation on the Southern California Coast. Archaic Prehistory, in the Western United States, Contributions in Anthropology, 1 (3): 1-14.

Webb, Edith Buckland

1983 Indian Life at the Old Missions. Lincoln: University of Nebraska Press.

Wheeler, G.M., A.A. Humphreys, and H.G. Wright
1879 Report Upon United States Geographical
Surveys West of the One Hundredth
Meridian: Archaeology. Washington, DC:
Government Printing Office.

White, William Sanford, and Steven Kern Tice
2002 Santa Catalina Island: Its Magic, People,
and History. Revised Edition. Glendora,
California: White Limited Editions.

### Windle, Ernest

1931 History of Santa Catalina. Avalon, CA: Catalina Islander.

### Wlodarski, R.J.

1978 Ralph Glidden: His museum and collection. The Masterkey 52(1): 4-10. Los Angeles: Southwest Museum.

### Wood, William

2008 "The trajectory of Indian Country in California: rancherías, villages, pueblos, missions, ranchos, reservations, colonies, and rancherias." Tulsa L. Rev. 44 (2008): 317.

1979 Ralph Glidden's Catalina investigations. The Masterkey 53(2): 55-61. Los Angeles: Southwest Museum.

1982 A Bibliography of Catalina Island
 Investigations and Excavations (1850-1980).

 Occasional Paper 9. Los Angeles: Institute of Archaeology, University of California,
 Los Angeles.

### **Cover Photos:**

Row 1 - Chairwoman Donna Yocum, San Fernando Band of Mission Indians; Chris Dorame, Gabrielino Tongva Indians of California; Sofya Samaniego-Ervin, Fernandeño Tataviam Band of Mission Indians; Art Morales, Tribal Elder, Gabrieleno/Tongva San Gabriel Band of Mission Indians

Row 2 – Kimberly Morales Johnson, Tribal Council Secretary, Gabrieleno/ Tongva San Gabriel Band of Mission Indians; Jess Valenzuela, Elders Council, San Fernando Band of Mission Indians; Geraldine Nunez, Elders Council member, Fernandeño Tataviam Band of Mission Indians; Tribal Chair, Robert Dorame, Gabrielino Tongva Indians of California

Fernandeño Tataviam Band of Mission Indians Gabrieleno/Tongva San Gabriel Band of Mission Indians San Fernando Band of Mission Indians

Photo Credit: Johnny Pérez

Gabrielino Tongva Indians of California

Photo Credit: Josef Jacques